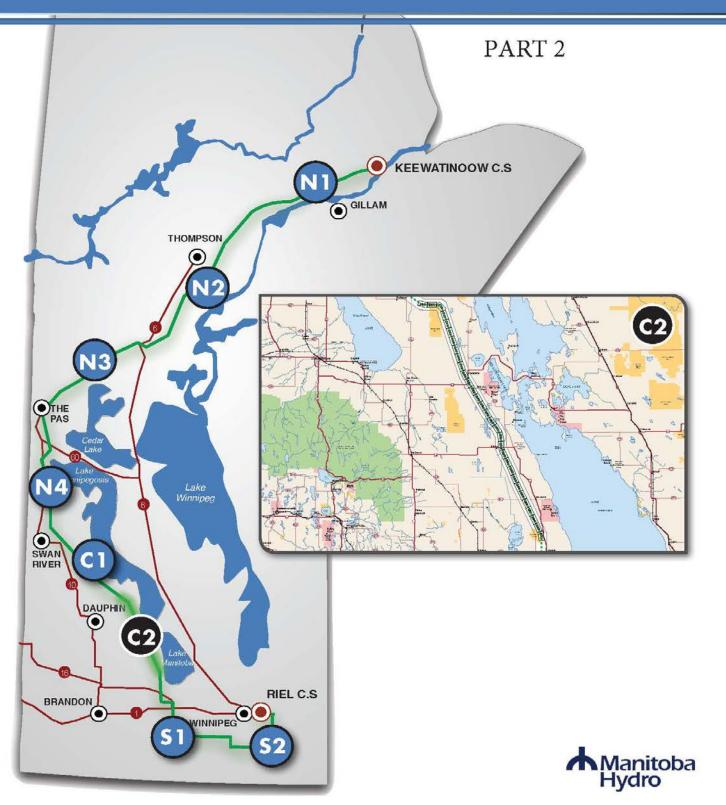
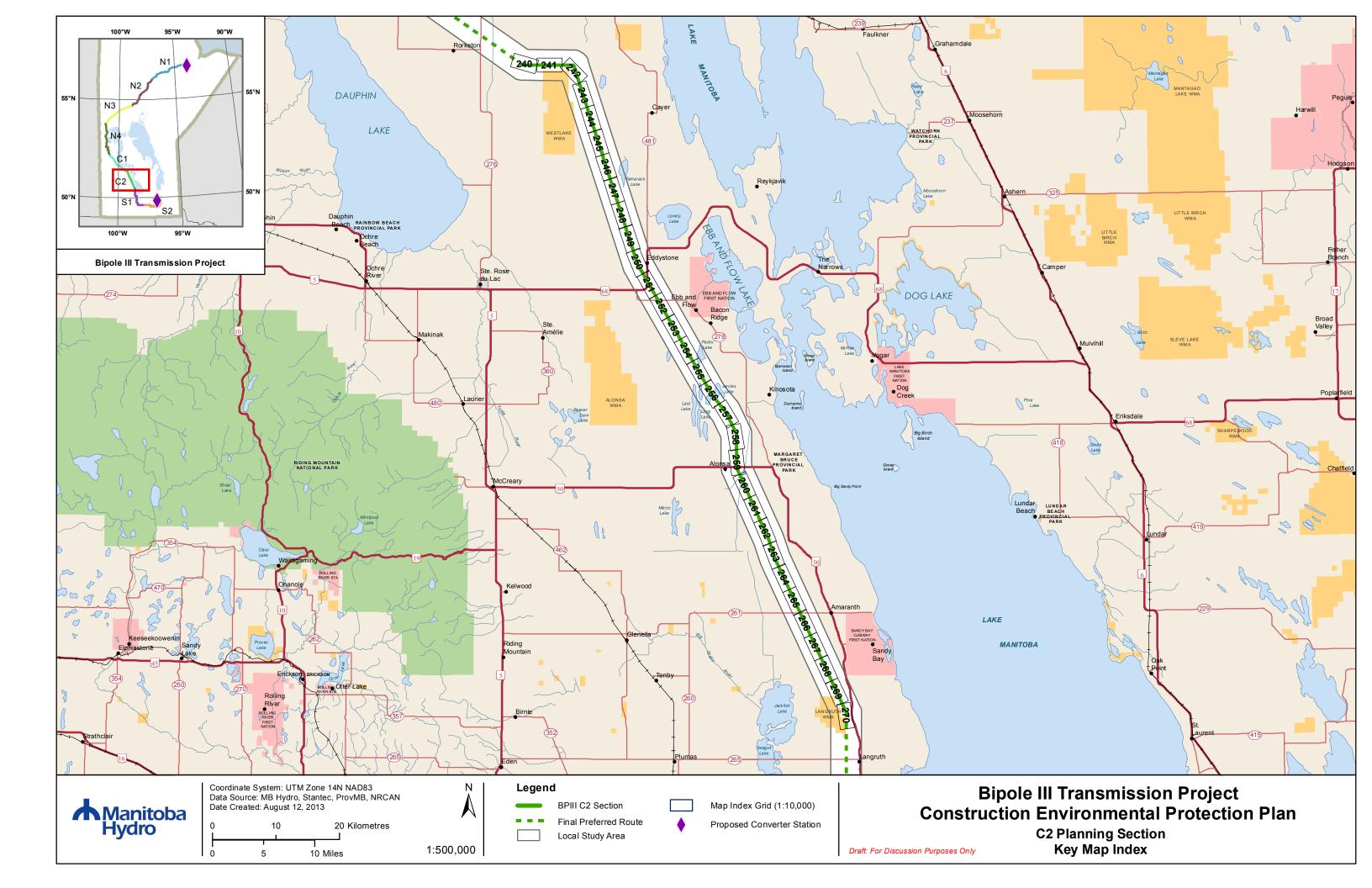
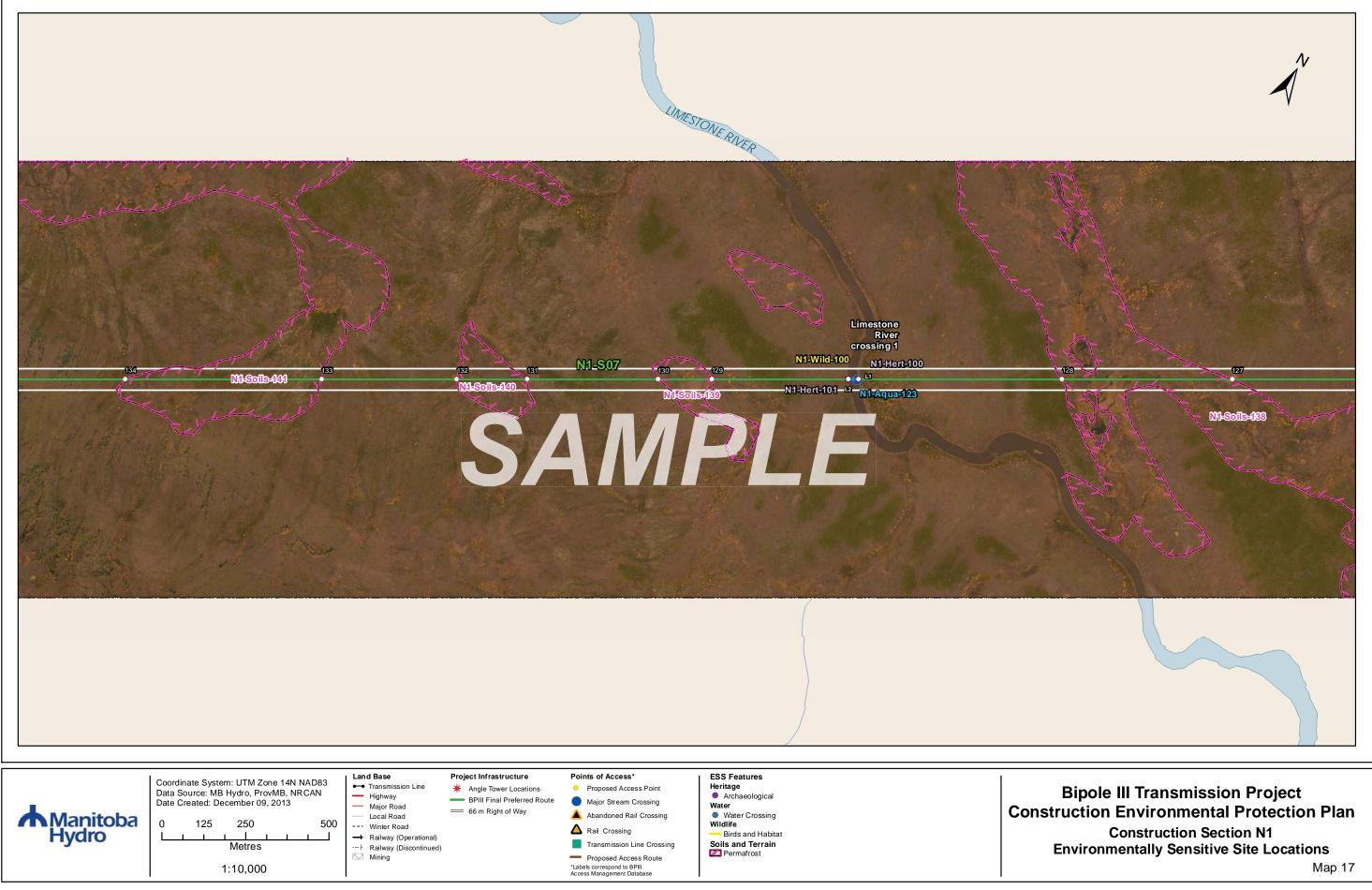
BIPOLE III TRANSMISSION PROJECT CONSTRUCTION ENVIRONMENTAL PROTECTION PLAN - SECTION C2 MAPBOOK



Aboriginal Traditional Knowledge

Manitoba Hydro recognizes the unique relationship Aboriginal communities have with their areas of use and is appreciative to all the communities who took time to share information about their history and culture as well as their valued knowledge and perspectives with regards to the Bipole III study area and Project. The ATK that has been shared assisted Manitoba Hydro in: developing a greater understanding of the study area; identifying potential Project effects; planning and designing the Project; developing potential mitigation measures, some of which can be found throughout this document.





SAMPLE MITIGATION TABLE (see adjacent KEY for additional information)

MAP NUMBER : 17¹

ESS Group : Water Crossing²

Sec- Seg ID	ESS ID	ESS Name	Easting	Northing	UTM Zone	Channel Width	Wet Width	Fish Habitat Class	Habitat Sensitivity
N1-S07	N1-Aqua- 123	Limestone River	754280	6280471	14N	12m	12m	Low	Important

Potential Effects: 4

Habitat loss & contamination from structure foundations & installations; increased erosion & sedimentation of streams; damage to stream banks; loss of riparian vegetation; fish habitat disturbance & impeded fish movement

Specific Mitigation: 5

- Carry out construction activities on frozen ground to minimize surface damage, rutting and erosion
- Use existing trails, roads or cut lines whenever possible as access routes

ESS Group : Birds and Habitat

Sec- Seg ID	ESS ID	ESS Name	Location	Start	Stop	UTM Zone	Distance
N1-S07		Limestone River crossing; movement route for raptors and waterfowl		E- 754292 N- 6280478	E- 754267 N- 6280463	14N	29 m

3

Potential Effects: 4

Higher risk of wire collision, risk of wire collision is localized to the right-of-way

Specific Mitigation: 5

- Adhere to reduced risk timing windows for protection of birds (August 1- April 30)
- Maintain setback during timing window

ESS Group : Permafrost

Sec-Seg ID	ESS ID	ESS Name	Location	Start	Stop	UTM Zone	Distance
N1-S07	N1-Soils-138	Permafrost	Site: 127 to 128	E-755259 N-6281038	E-754819 N-6280783	14N	509 m

Potential Effects: 4

Melting or loss of permafrost due to disturbance of the active layer

Specific Mitigation: 5

- Carry out construct on activities on frozen ground to minimize surface damage and rutting
- Use existing trails, roads or cut lines whenever possible as access routes
- Avoid organic soils containing permafrost to the extent possible
- Remove trees by low-disturbance methods

*ESS and mitigation shown includes only a sample of actual mitigation for the ESS features listed; refer to the Construction Environmental Protection plan for all specific mitigation measures recommended

KEY to SAMPLE MITIGATION TABLE

- **1** Map on which ESS listed in the ESS Location Summary tables are illustrated
- **2** ESS Group classification of ESS shown on the map
- **3** ESS location summary; includes the following fields:

 - ESS Name Brief name/description of ESS
 - Easting/Northing UTM coordinates of ESS location (for points only)
 - with the ROW (lines and polygons only)
 - field (lines and polygons only)
 - ٠ applicable and as information is available)
- **4** Potential effects identified for ESS listed in the ESS Location Summary table
- **5** Mitigation measures identified for ESS listed in the ESS Location Summary table

ESS NAMING CONVENTION

CATEGORY	GROUP (Number Series Representing Group)	ESS ID (Section ID-Category-Group Number)			
Access	Intersection (100)	N1-Acss-100			
Ecosystem	Habitat (100)	N1-Eco-100			
	Research (200)	N1-Eco-200			
	Species of Concern (300)	N1-Eco-300			
Heritage	Archaeological (100)	N1-Hert-100			
	Cultural (200)	N1-Hert-200			
	Historic (300)	N1-Hert-300			
Land Use	Conservation (100)	N1-LUse-100			
	Crown Land Encumbrance (200)	N1-LUse-200			
	Recreation (300)	N1-LUse-300			
	Residential (400)	N1-LUse-400			
Resource Use	Agriculture (100)	N1-RUse-100			
	Food/Medicinal (200)	N1-RUse-200			
	Forestry (300)	N1-RUse-300			
	Hunting/Fishing (400)	N1-RUse-400			
	Trapping (500)	N1-RUse-500			
Soils and Terrain	Permafrost (100-200)	N1-Soils-100			
	Erosion (300)	N1-Soils-300			
	Terrain (400)	N1-Soils-400			
Water	Water Crossing (100)	N1-Aqua-100			
	Groundwater (200)	N1-Aqua-200			
	Wetlands (300)	N1-Aqua-300			
Wildlife	Birds and Habitat (100)	N1-Wild-100			
	Mammal and Habitat (200)	N1-Wild-200			
	Reptiles/Amphibians and Habitat (300)	N1-Wild-300			

• Sec-Seg - ID of the construction section (i.e. N1) and segment (i.e. S03) for ESS location • ESS ID - Site specific ID assigned to each ESS according to **naming convention** listed below

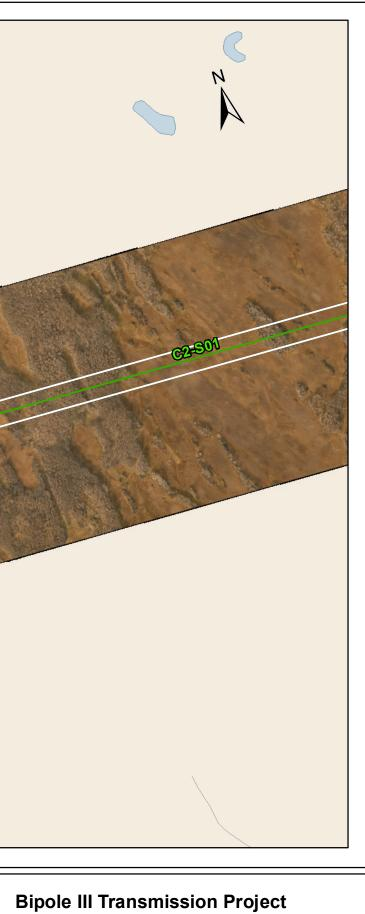
Location - site identification numbers for the start and stop site points of ESS intersection

• Start/Stop - UTM coordinates of the start/stop identification numbers listed in the "Location"

Characteristics of stream crossings identified in the ESS Location Summary tables (where

estination of the section of the sec
Tower 108 E-469954, N-5690985

A Manitoba Hydro	Coordinate System: UTM Zone 14N NAD83 Data Source: MB Hydro, ProvMB, NRCAN Date Created: April 12, 2014 Version: Draft 0 125 250 500 Metres 1:10,000	Land Base Transmission Line Highway Major Road Local Road Kinter Road Railway (Operational) Hailway (Discontinued) First Nation Mining Provincial Forest	Project Infrastructure Angle Tower Locations BPIII Final Preferred Route 66 m Right of Way	Points of Access* Proposed Access Point Major Stream Crossing Abandoned Rail Crossing Rail Crossing Transmission Line Crossing Proposed Access Route 'Labels correspond to BPIII Access Management Database	ESS Features	Draft: For J



Bipole III Transmission Project struction Environmental Protection Plan Construction Section N4 Environmentally Sensitive Site Locations

Discussion Purposes Only

				C2-S		
Manitoba	Coordinate System: UTM Zone 14N NAD83 Data Source: MB Hydro, ProvMB, NRCAN Date Created: April 12, 2014	Land Base ← Transmission Line Highway Major Road — Local Road	Project Infrastructure Angle Tower Locations BPIII Final Preferred Route 66 m Right of Way	Points of Access* Proposed Access Point Major Stream Crossing Abandoned Rail Crossing Aaandoned Rail Crossing Rail Crossing Transmission Line Crossing Transmission Line Crossing Proposed Access Route "Labels correspond to BPII Access Management Database	WESTLAKE WILDLIFE MANAGEMEN	



	Tower 109 E-477944, N-5690951 Ø24703-901 Ø24703-901 Ø24703-901 Ø24703-901 Ø24703-901 Ø24703-901 Ø24703-901 Ø24703-901	
C21RU30-800		

Coordinate System: UTM Zone 14N NAD83 Land Base Project Infrastructure Points of Access* ESS Features Data Source: MB Hydro, ProvMB, NRCAN	
Date Created: April 12, 2014	Cons
Version: Draft	Draft: For



Bipole III Transmission Project struction Environmental Protection Plan Construction Section N4 Environmentally Sensitive Site Locations

Siscussion Purposes Only

ESS Group: Birds and Habitat

Sec-Seg ID	ESS ID	ESS Name	Easting	Northing	UTM Zone
C2-S02	C2-Wild-100	Nearby great blue heron colony	478830	5688237	14N

Potential Effects:

Higher risk of wire collision, Disturbance during breeding and nesting, risk of wire collision is localized to the right-of-way while construction disturbance can affect colonies up to 1000 meters away

Specific Mitigation:

- Adhere to reduced risk timing windows for protection of birds (August 1- April 30)
- Maintain applicable setback during nesting and breeding timing window
- Conduct priority assessment for bird diverters and other measures prior to transmission line stringing
- Install bird diverters or other measures at high priority sites

ESS Group: Forestry

Sec-Seg ID	ESS I D	ESS Name	Easting	Northing	UTM Zone
C2-S02	C2-RUse-300	Shelterbelt	478830	5688237	14N
C2-S02	C2-RUse-301	Shelterbelt	478830	5688237	14N
C2-S02	C2-RUse-302	Shelterbelt	478830	5688237	14N
C2-S02	C2-RUse-303	Shelterbelt	478830	5688237	14N

Potential Effects:

Removal in area of ROW intersect

Specific Mitigation:

- Carry out construction activities on frozen or dry ground to minimize surface damage, rutting and erosion
- Identify and flag prior to start of work
- Burn clearing debris during winter months only and ensure that all fires are extinguished prior to spring break-up
- Notify landowner regarding construction activities and schedule, and address concerns prior to start of work
- Where applicable, ensure compensation agreement is in place prior to start of work
- Use existing access trails, roads or cut lines whenever possible as access routes
- Limit all equipment to project footprint only, where possible

Version: Draft

MAP NUMBER: 242

			and the second second				
	1000/1000 2-0				Mary 199		
and the					Real Contraction		
a China China	A A A A A A			Margar and Col			
						C2+S02	
	-Martin Aller		State State	Marine Province	Stand Land		日本に
	the second	Francista Species	8 24 J T	PER LANCE	the second second	~~ (26) (***)	
Aller			16220	Service 2	16		
	The second second				1. 2		
					(
)		
	Coordinate System: UTM Zone 14N NAD83	Land Base	Project Infrastructure	Points of Access*	ESS Features		
	Data Source: MB Hydro, ProvMB, NRCAN Date Created: April 12, 2014	 Transmission Line Highway 	✤ Angle Tower Locations	 Proposed Access Point Major Stream Crossing 			
A Manitoba Hydro	Version: Draft 0 125 250 500	Major Road Local Road Winter Road	66 m Right of Way	 Abandoned Rail Crossing Rail Crossing 		Cor	ารเ
Hyaro		Railway (Operational) + Railway (Discontinued) First Nation		 Transmission Line Crossing Proposed Access Route 			
	1:10,000	Mining Provincial Forest		*Labels correspond to BPIII Access Management Database		Draft: F	=or E



Discussion Purposes Only

					COLE
Manitoba	Coordinate System: UTM Zone 14N NAD83 Data Source: MB Hydro, ProvMB, NRCAN Date Created: April 12, 2014 Version: Draft	Land Base → Transmission Line → Highway → Major Road → Local Bend → G6 m Right of W	ations Proposed Access Point red Route Major Stream Crossing	ESS Features	Const

- + Railway (Discontinued)

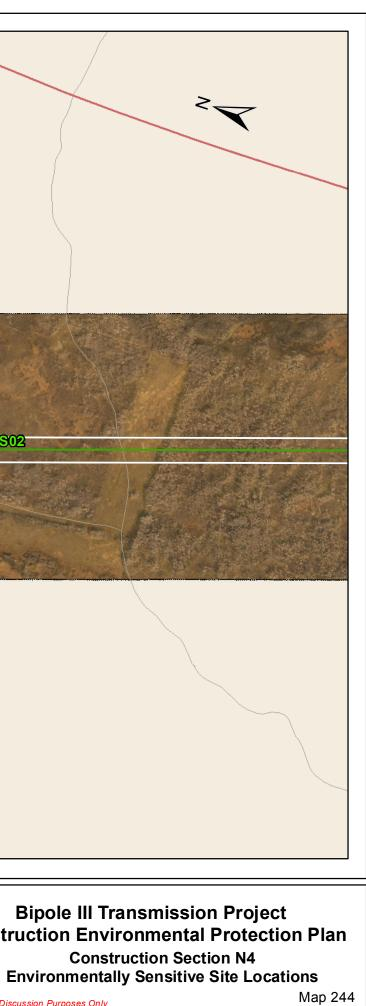
First Nation Mining Provincial Forest

Metres

1:10,000

Proposed Access Route
 *Labels correspond to BPIII
 Access Management Database

	Dra	ft:	Fo	r D	iso



scussion Purposes Only

				7		
				CP2-S		
Manitoba Hydro	Coordinate System: UTM Zone 14N NAD83 Data Source: MB Hydro, ProvMB, NRCAN Date Created: April 12, 2014 Version: Draft 0 125 250 500 Materia	Land Base Transmission Line Highway Kajor Road Local Road Railway (Operational)	Project Infrastructure Angle Tower Locations BPIII Final Preferred Route 66 m Right of Way	Points of Access* Proposed Access Point Major Stream Crossing Abandoned Rail Crossing Rail Crossing Transmission Line Crossing	ESS Features Land Use Crown Land Encumbrance	Const

Proposed Access Route
 *Labels correspond to BPIII
 Access Management Database

Railway (Discontinued)

First Nation Mining Provincial Forest

Metres

1:10,000

D	raft:	For	Dis



Environmentally Sensitive Site Locations

scussion Purposes Only

				C2ESO2	
Manitoba Hydro	Coordinate System: UTM Zone 14N NAD83 Data Source: MB Hydro, ProvMB, NRCAN Date Created: April 12, 2014 Version: Draft 0 125 250 500 Metres	Land Base Transmission Line Highway Major Road Local Road Winter Road Railway (Operational) + Railway (Discontinued) Railway (Discontinued)	ons Proposed Access Point Route Major Stream Crossing	ESS Features	Const

First Nation Mining Provincial Forest

1:10,000

Proposed Access Route
 *Labels correspond to BPIII
 Access Management Database

Draft: For Dis



truction Environmental Protection Plan Construction Section N4 Environmentally Sensitive Site Locations

iscussion Purposes Only

					/
	_				
		(
)			
		/			
		/			/
					/
					/
					/
					/
La state A					
A REPORT OF	Joi I	C24RU30-304			
		0/ 7/		62-502	
	2 All and a set of a			CHOIL	
States & optimis					
A PERSONAL PROPERTY	MELLING AND		CHAN SHARE		The man
				V BARAA	A Carlo and
			S. C. C. Constant	一人 " 不可得 所 你	
CHARLE CONTRACT					Without Re. Toron
		$\langle \rangle$			
		l l l l l l l l l l l l l l l l l l l			
	Coordinate System: UTM Zone 14N NAD83 Data Source: MB Hydro, ProvMB, NRCAN	Land Base Project Infrastructure ←● Transmission Line ★ Angle Tower Locations	Points of Access* Proposed Access Point	ESS Features Heritage	
	Date Created: April 12, 2014	Highway Majar Band Majar Band	te 🛛 Major Stream Crossing	Heritage Archaeological Resource Use	0
Manitoba Hydro	0 125 250 500	Local Road May	Abandoned Rail Crossing Rail Crossing	Porestry	Cons
Hydro		Railway (Operational) A aliway (Discontinued)	Rail Crossing Transmission Line Crossing		

Proposed Access Route
 *Labels correspond to BPIII
 Access Management Database

Railway (Discontinued)

First Nation Mining Provincial Forest

Metres

1:10,000

			-	_	
)ra	π: .	FO	rD	1:



Environmentally Sensitive Site Locations

iscussion Purposes Only

ESS Group: Forestry

Sec-Seg ID	ESS ID	ESS Name	Location	Start	Stop	UTM Zone	Distance
C2-S02	C2-RUse-304	Shelterbelt	Site: 1 to 2	E-484045 N-5672007	E-484056 N-5671973	14N	35m

Potential Effects:

Removal in area of ROW intersect

Specific Mitigation:

- Carry out construction activities on frozen or dry ground to minimize surface damage, rutting and erosion
- Identify and flag prior to start of work
- Burn clearing debris during winter months only and ensure that all fires are extinguished prior to spring break-up
- Notify landowner regarding construction activities and schedule, and address concerns prior to start of work
- Where applicable, ensure compensation agreement is in place prior to start of work
- Use existing access trails, roads or cut lines whenever possible as access routes
- Limit all equipment to project footprint only, where possible

Version: Draft

MAP NUMBER: 247