

## **TECHNICAL REVIEW COMMITTEE**

## A TECHNICAL REVIEW REPORT PREPARED FOR

# THE RURAL MUNICIPALITY OF GRASSLAND

## **HYLIFE – BLANTON FEEDERS**

SE 1/4 13-6-21 WPM

TRC 12-076

March 11, 2021

#### A. INTRODUCTION – THE TEAM

The Technical Review Committee (TRC) is supported by the following department personnel:

#### Agriculture and Resource Development (ARD)

- Aggregate Resource Planner
- Agricultural Engineer
- Business Development Specialist
- Crown Lands Manager
- Fish Habitat Specialist
- Groundwater Specialist
- Habitat Mitigation and Wildlife Land Specialist
- Land-Water Specialist
- Livestock Environment Specialist
- Nutrient Management Specialist
- Veterinarians

#### Conservation and Climate (CC)

- Environmental Engineer
- Environment Officer
- Water Rights Licensing Technologist

#### Infrastructure (MI)

- Senior Development Review Technologist
- Senior Flood Protection Planning Officer

#### Municipal Relations (MR)

- Community Planners

And any other specialist or department that may have an interest, which may be consulted during the process.

#### THE TECHNICAL REVIEW COMMITTEE (TRC) REPORT

#### Purpose of TRC Reports

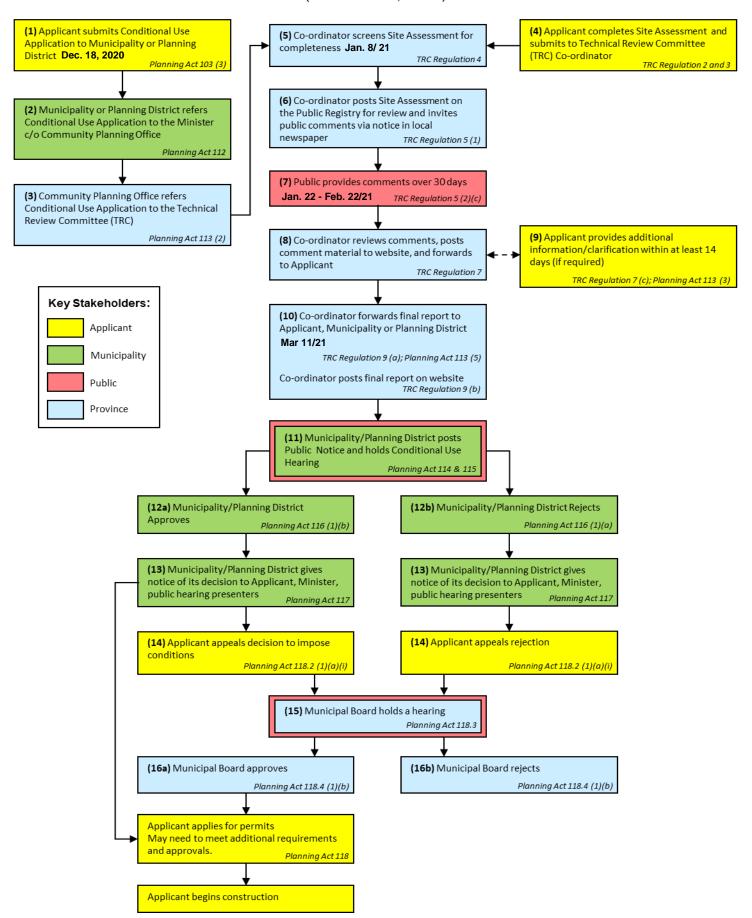
To provide objective, credible, technically-based assessments that:

- a) Enable municipal councils or planning districts to make informed Conditional Use Permit decisions:
- b) Create a common stakeholder understanding of a livestock proposal, potential impacts and related regulatory requirements and safeguards;
- c) Provide a vehicle/forum that enables the sharing of public concerns and proponent responses;
- d) Offer recommendations to both municipal councils, planning districts and proponents; and
- e) Represents the fulfillment of the TRC's role as per 116(1)(b)(i) of *The Planning Act* to determine, based on available information, that the proposed operation will not create a risk to health, safety or the environment, or that any risk can be minimized through the use of appropriate practices, measure and safeguards.

Should the municipal council provide conditional approval of the proposal, the project proponent may be required to obtain various permits and licenses from the province to address in greater detail environmental aspects of the proposal. As of November 1, 2019, a proponent may appeal a municipal council's rejection of their application or appeal a condition imposed related to municipal council's approval. Appeals are made to the Municipal Board.

## **Livestock Technical Review Process**

(November 1, 2019)



#### **B. DESCRIPTION OF PROPOSED LIVESTOCK OPERATION**

Further information can be found at <a href="https://www.gov.mb.ca/mr/livestock/public registries.html">https://www.gov.mb.ca/mr/livestock/public registries.html</a>

Applicant: Hylife Ltd.

Site Location: SE 1/4 13-6-21 WPM. Refer to map below.

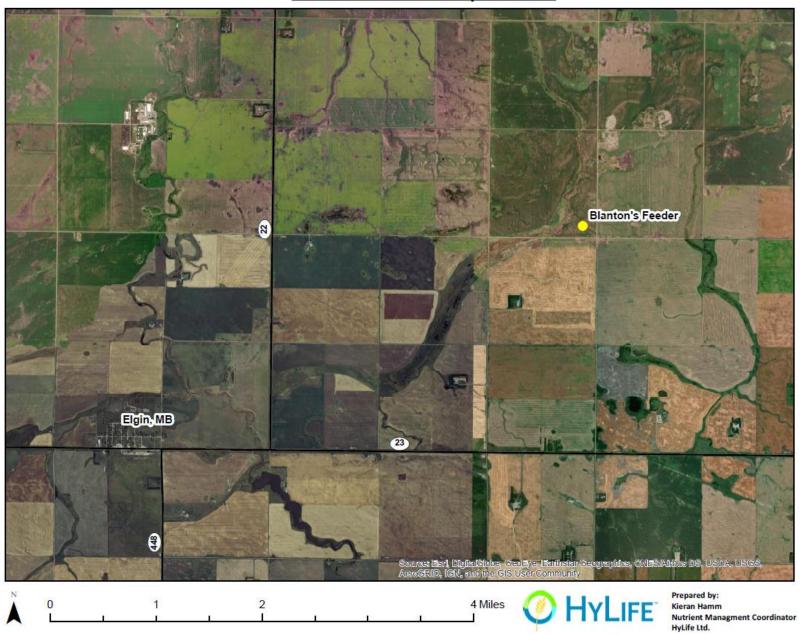
**Proposal:** To establish a 10,000 grower/finisher operation (1,430 Animal Units).

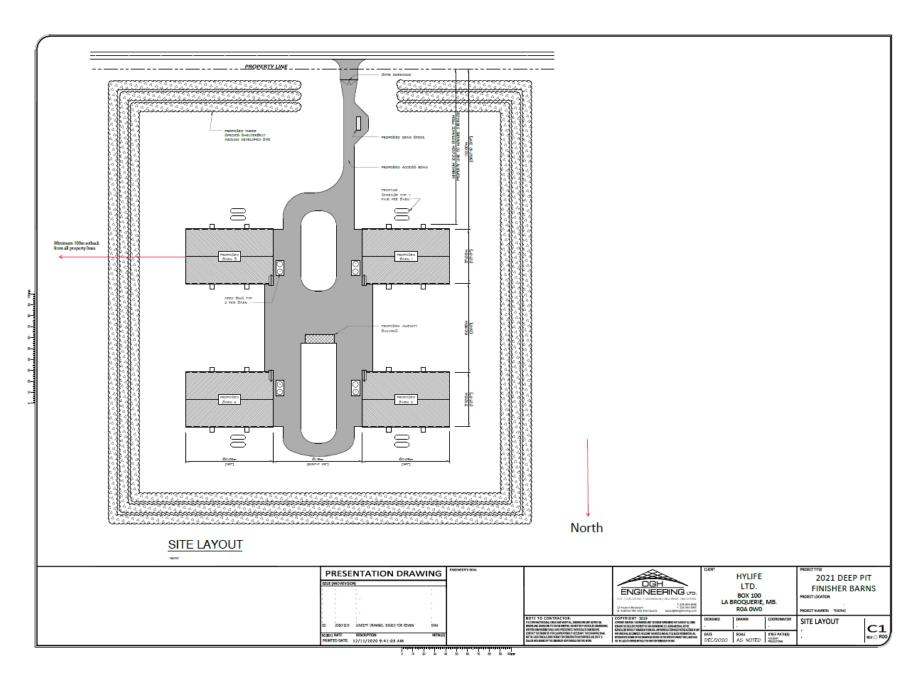
This will involve the following:

Construction of four barns.

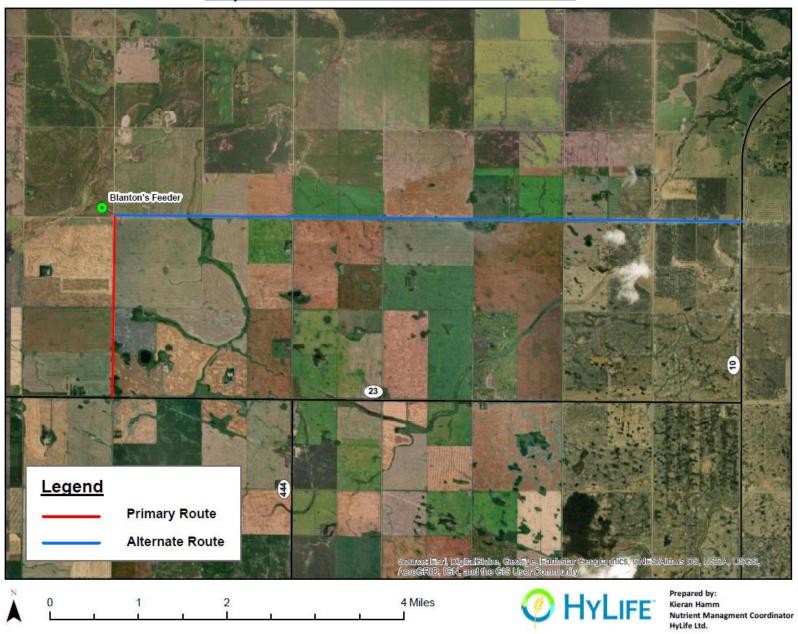
- · Under-barn concrete manure storage facility.
- Consuming a maximum of 22,000 imperial gallons of water per day from a proposed well.
- · Rendering mortalities
- Truck haul routes as shown in map below

## **RM of Grassland - Proposed Site**





## **Proposed Blantons Feeder - Truck Haul Route**



## C. SITE ASSESSMENT OVERVIEW

## **Provincial Technical Overview of TRC 12-076 – Hylife Blanton Feeders**

Item No.	Provincial Requirements  Submitted complete	Confirmed	Related Provincial Safeguards  Technical Review Committee Regulation 119/2011 requires an	Dept.
2	Clearly identified the current and proposed type and number of animals and animal units	X	applicant to submit a completed site assessment.  HyLife Blanton's Feeder is currently seeking Conditional Use approval to build a 10,000 head grower-finisher pig barn. This is equivalent to 1,430 animal units (AU).	MR ARD <sup>1</sup>
	Project clearly defined as:	Х	The project is clearly defined as an animal confinement facility.	СС
3	1,430 AU animal confinement facility	Х	Each of the four (4) proposed barns will house 2,500 head (grower/finishers) = 357.5 AU per barn for a total of 10,000 head = 1,430 AU. The proponent intends to construct a (3) row shelterbelt around the perimeter of all four barns. Manure will be stored in deep under barn pits.	MR
4	Identified all existing and proposed buildings and structures and related separation distances	X	Grassland Municipality Zoning By-law No. 23-2016 – The SE-13-06-21WPM is zoned "AG" Agricultural General Zone. Livestock operations 251AU or more in size in the "AG" zone require conditional use approval from Council.  The proposed facilities meet minimum zoning by-law mutual siting and setback requirements between non-earthen manure storage facilities and animal housing facilities and the nearest unrelated single dwelling and designated area.	MR
5	Demonstrated project site is not located within Nutrient Management Zone N4 or any Nutrient Buffer Zone	х	The project site is not located within Nutrient Management Zone N4 or any Nutrient Buffer Zone.	ARD <sup>2</sup>

<sup>1</sup> Agri-Resource Branch

<sup>&</sup>lt;sup>2</sup> Water Science and Watershed Management Branch

Item No.	Provincial Requirements	Confirmed	Related Provincial Safeguards	Dept.
6	Identified suitable water source and a water consumption rate of 22,000 imperial gallons per day	X	This project proposal has noted an estimated water usage that will exceed 25,000 litres per day, therefore a Water Rights Licence will be required. The proponent has submitted an Application to Construct a Well and Divert Groundwater, and a Groundwater Exploration Permit (GEP), as well as an amendment to the GEP, have been issued for this project; however, another amendment request is required in order for exploration activity to take place on the stated land base as this land location is not included in either of the GEP documents.	СС
7	Proposed project site meets development plan, zoning by-law	X	The Planning Act requires that development plans must include a livestock operation policy that guides zoning by-laws dealing with livestock operations.  The Planning Act requires municipalities to issue development permits for any development on a site. All development must comply with the Zoning By-law and Development Plan. Any proposed development that does not meet the separation distances or setbacks requires Council approval and a public process to vary those requirements.  Designation  The proposed livestock operation, located in the SE ½ 13-06-21WPM in Grassland Municipality, is designated RURAL POLICY AREA (Dennis County Planning District Development Plan By-law No. 12) and the proposal complies with Development Policies PART 3, 3.3.3 (Livestock Production).  Zoning The proposed site is zoned ""AG" Agricultural General Zone (Grassland Municipal Zoning By-law No. 23-2016) and has a minimum site area requirement of 80 acres with a minimum site width requirement of 1,000 feet.  The proposed project complies with the Grassland Municipal Zoning By-law No. 23-2016.  A validated Development Permit / Building Permit and Conditional Use Order must be obtained from the Dennis County Planning District prior to commencement of construction.	MR

Item No.	Provincial Requirements	Confirmed	Related Provincial Safeguards	Dept.
8	Identified any unsealed abandoned wells on the project site or spread fields	Pending	The provincial water well database does not contain information for well(s) located on the proposed property at SE 13-6-21W. The database indicates that there are wells present within the proposed spread field locations. If any of these wells are in use then a minimum buffer as outlined in regulations must be maintained during spreading. These wells should be located and properly sealed if they are still present and not in use and a sealed well report must be filed with the Groundwater Management Section of Agriculture and Resource Development for each well sealed. Information on well sealing and well sealing reports are available from Agriculture and Resource Development (204-945-6959) or: <a href="https://gov.mb.ca/water/groundwater/wells_groundwater/index.html">https://gov.mb.ca/water/groundwater/wells_groundwater/index.html</a> . A well drilling professional should seal all but the most basic wells. A list of currently licensed well drilling professionals can also be accessed from the above web page.	ARD <sup>3</sup>
9	Identified suitable manure storage methods	х	A permit to construct the proposed manure storage facility for each operation must be obtained, prior to initiating any of the construction work, in accordance with the Livestock Manure and Mortalities Management Regulation. An application for a permit to construct each manure storage facility must be submitted to Environmental Approval Branch of Conservation and Climate (EABDirector@gov.mb.ca). Design guidelines and application forms are available at: <a href="https://www.gov.mb.ca/sd/waste_management/livestock_program/index.html">https://www.gov.mb.ca/sd/waste_management/livestock_program/index.html</a> .	СС
10	Identified acceptable manure application methods	Х	The proponent must submit and adhere to a manure management plan approved for the facility per the Livestock Manure and Mortalities Management Regulation (MR 42/98).	СС
11	Mortalities disposal methods identified (rendering)	X	The proponent has indicated that mortalities will be dealt with by rendering. This is an acceptable method under the LMMMR (MR 42/98). More specific information is included in the Livestock Manure and Mortalities Management Regulation and at: <a href="https://www.gov.mb.ca/sd/waste_management/livestock_program/index.html">https://www.gov.mb.ca/sd/waste_management/livestock_program/index.html</a> .	СС

\_

<sup>&</sup>lt;sup>3</sup> Water Science and Watershed Management Branch

Item No.	Provincial Requirements	Confirmed	Related Provincial Safeguards	Dept.
12	Proposed suitable setback distances from water and property lines for manure, livestock and mortalities	X	The Assessment Report identifies that the water use for the livestock operation is from a proposed new well. The report indicates that the location of the new well is yet to be determined. For a proposed new well, The Well Standards Regulation under The Groundwater and Water Well Act ( <a href="https://web2.gov.mb.ca/laws/statutes/ccsm/g110e.php">https://web2.gov.mb.ca/laws/statutes/ccsm/g110e.php</a> ) should be consulted. The regulation requires a minimum 100-metre separation distance between a well and confined livestock areas or manure storage facilities.	ARD⁴
		Х	The proponent indicates that setback distances meet minimum requirements set out in the Livestock Manure and Mortalities Management Regulation MR 42/98.	СС
13	Indicated if proposed project site is within designated flood area or is otherwise at risk of flooding	Х	This site is not in a designated flood area. MI does not have any information about flood risk in this location.	МІ
14	Proposed acceptable odour control measures	X	The proponent has indicated that a shelterbelt will be established. Manure will be stored in deep, under-barn pits. There is no plan for an outdoor storage. This may result in reduced odours from the manure while in storage but the manure will have to be pumped out and land applied twice a year. Should odour become a problem for neighbouring residents, there is a complaints process under The Farm Practices Protection Act. A person who is disturbed by any odour, noise, dust, smoke or other disturbance resulting from an agricultural operation may make a complaint, in writing, to the Manitoba Farm Industry Board. The Act is intended to provide for a quicker, less expensive and more effective way than lawsuits to resolve nuisance complaints about farm practices. It may create an understanding of the nature and circumstances of an agricultural operation, as well as bring about changes to the mutual benefit of all concerned, without the confrontation and the expense of the courts.	ARD⁵
		Х	The proponent intends to construct a (3) row shelterbelt around the perimeter of all four barns. Manure will be stored in deep under barn pits.	MR

Water Science and Watershed Management Branch
 Agri-Resource Branch

Item No.	Provincial Requirements	Confirmed	Related Provincial Safeguards	Dept.
	Proposed sufficient and suitable land for manure spreading with minimum setbacks from water	х	The required land base for Blanton's Feeder is 2,469 acres. Blanton's Feeder has satisfied the land requirement by demonstrating that they have access to 2691 suitable acres. Additional information is provided in Appendix A.	ARD <sup>6</sup>
15	sources	Х	During manure spreading, setback distances to all groundwater and surface water features as prescribed under the Livestock Manure and Mortalities Management Regulation should be considered as a minimum distance.	СС
16	Indicated if spread fields are located in the Red River Valley Special Management Area or any other regularly inundated area	Х	This project is not located in the Red River Valley Special Management Area or any other regularly inundated area.	сс
17	Proposed spread fields that meet development plan and zoning by-law requirements	х	All lands identified for manure spreading are designated "RURAL POLICY AREA" and zoned "AG" Agricultural General Zone.  Said land use designation and municipal zoning district (above) allow spreading of manure associated with newly siting and/or expanding livestock operations.	MR
	Proposed acceptable manure transportation methods	х	The transport of livestock manure is subject to Section 9 of the Livestock Manure and Mortalities Management Regulation. The proponent has indicated a dragline as means of manure transportation. This is considered acceptable under the Livestock Manure and Mortalities Management Regulation.	СС
18		X	Please be advised that any structures placed within the controlled area of PTH 22 and PTH 23 (125 feet from the edge of the right-of-way) requires a permit from our office. The contact is Sheena del Rosario at (204) 945-3457 or <a href="mailto:sheena.Delrosario@gov.mb.ca">sheena.Delrosario@gov.mb.ca</a> . The placements of temporary drag lines or any other temporary machinery/equipment for manure application within the right-of-way of PTH 22 and PTH 23 requires permission from our regional office in Brandon. Please contact the Regional Planning Technologist, Brian Hickman at (204) 726-6822 or <a href="mailto:Brian.Hickman@gov.mb.ca">Brian.Hickman@gov.mb.ca</a> . In addition, please notify the Regional Planning Technologist for the placement of temporary draglines or other temporary equipment for manure application within the controlled area of PTH 22 and PTH 23 (125 feet from the edge of the right-of-way).	MI

<sup>&</sup>lt;sup>6</sup> Agri-Resource Branch

Item No.	Provincial Requirements	Confirmed	Related Provincial Safeguards	Dept.
19	Identified suitable trucking routes and access points	Х	The primary proposed truck haul route will utilize an existing municipal road connecting onto PTH 23. The secondary proposed route will utilize an existing municipal road connecting onto PTH 10. Manitoba Infrastructure supports the primary proposed route utilizing PTH 23 rather than using the secondary route connecting onto PTH 10.	МІ
20	Identified proposed trucking routes – local roads	Х	The proposed site is accessed by a municipal road south from the site intersecting with PTH No. 23. An alternate route involves use of a municipal road east from the site intersecting with PTH No. 10.  As per Section 116(2) of <i>The Planning Act</i> , municipalities as a condition of approval may require proponent to enter into a development agreement regarding the condition and upkeep of local roads used as truck haul routes.	MR
21	Known rare species will not be impacted on new sites/lands	X	The information provided in the assessment suggest that there will not be any conflicts with species protected under the <i>Endangered Species and Ecosystems Act</i> and/or <i>Species at Risk Act</i> , or designated as rare or uncommon by the Manitoba Conservation Data Centre (MBCDC). This review is based on existing data known to the MBCDC of the Wildlife and Fisheries Branch at the time of the review. These data are dependent on the research and observations of our scientists and reflects our current state of knowledge. An absence of data does not confirm the absence of any rare or endangered species. Many areas of the province have never been thoroughly surveyed, however, and the absence of data in any particular geographic area does not necessarily mean that species or ecological communities of concern are not present. The information should, therefore, not be regarded as a final statement on the occurrence of any species of concern. All future observations of rare or endangered species made by the proponent should be reported to the MBCDC for further review.	ARD <sup>7</sup>

**Provincial Departments:** Agriculture and Resource Development (ARD), Conservation and Climate (CC), Infrastructure (MI), Municipal Relations (MR)

<sup>&</sup>lt;sup>7</sup> Wildlife and Fisheries Branch

## D. PUBLIC COMMENTS AND DISPOSITIONS

Public Comment Summary				
Jim and Kim Draper Municipality of Grassland	OPPOSED  Commenters own Century Farm farmed by their family for 115 years. They are concerned about concentration and proximity of multiple pig operations' to the village of Elgin. Also concerned about water supply. Elgin's water supply has been compromised recently and commenters feel these new operations will further contribute to the problem. They have been informed new wells have been dug and there is a pipeline proposed to bring water to nearby Hylife operations.			
Clark and Shannon Combs Elgin, MB	<ul> <li>OPPOSED Commenters are nearby farm owners and have the following concerns: <ol> <li>Water quality and supply – their farm well has dropped 6 feet between Apr/2020 – Feb/2021 and are concerned new operation will exacerbate issue. Concerned about decreased water quality due to runoff and contaminant leaching caused by hog manure.</li> <li>Roads – concerned that taxes collected from proposed operations would not pay for increased road maintenance and that the burden will fall to the tax payers of Grasslands instead of Hylife.</li> <li>Community building – commenter is concerned about impact of proposed operation on Whitewater Park. Further, hidden agendas, disregard of local residents' concerns and questions, and twisted words do not promote community building. Hylife is a large corporation owned by stakeholders from Japan and Thailand, the profit from the operation will not be spent in this community.</li> </ol> </li> </ul>			
Hannah Beghin Municipality of Grassland	CONCERNED  Has concerns about Hylife multiple hog operation proposals in the area. There have never been pig barns in the area and now there are two proposals and one already approved in the vicinity of Elgin. Concerned that municipality will not be able to properly maintain road with extra use (it is already an issue), and ethical issues surrounding water. There have been water quality issues in the area for quite sometime, and there is often not adequate water for the residents, yet hog operations will have water piped in. Finally, concerned that tax revenue generated by Hylife will not be sufficient for the services they will benefit from.			
Chris and Mavis Winters Municipality of Grassland	OPPOSED  Would ratepayer concerns ever outweigh adequate technical assessment? Concerned about offensive odour, decrease in residential property value, increased truck traffic and expense to Municipality/taxpayers. We are hoping careful consideration is made in this decision, and the taxpayers' concerns are heard, as the quality of rural life for many residents will be affected.			
Denise Trafford Calgary	OPPOSED  Commenter grew up in SW Manitoba and is concerned about factory hog sites that have come up in the area. Hog industry owns Manitoba. Has seen how hog industry has changed Killarney and her family is moving out of the area. Company is foreignowned, employ inhumane and cruel sow stalls, pollute waterways and wells and disrespect communities around them, get special handouts from government/taxpayers' money.			

A full copy of the public comments as well as the proponent's response may be viewed on the public registry at: <a href="https://www.gov.mb.ca/mr/livestock/public\_registries.html">https://www.gov.mb.ca/mr/livestock/public\_registries.html</a>

See Appendix B for the proponent's response to the public comments.

#### E. CONCLUSIONS AND RECOMMENDATIONS

#### Conclusion

The information contained in the Site Assessment submitted by the proponent generally meets provincial requirements. In addition, based on available information it has been determined that the proposed operation will not create a risk to health, safety or the environment, or that any risk can be minimized through the use of appropriate practices, measures and safeguards.

#### **Recommended Actions to Council**

- 1. As per Section 114(1) of *The Planning Act*, at least 14 days before the date of the hearing, Council must:
  - a) send notice of the hearing to
    - i. the applicant,
    - ii. the Minister (c/o the Brandon Community Planning Office),
    - iii. all adjacent planning districts and municipalities, and
    - iv. every owner of property located within three kilometres of the site of the proposed livestock operation, even if the property is located outside the boundaries of the planning district or municipality;

and

- b) post a copy of the notice of hearing on the affected property in accordance with Section 170 of *The Planning Act*.
- 2. Council should specify the type(s) of operation, legal land location, number of animals in each livestock category and total animal units in its Conditional Use Order.
- 3. As per Section 117 of *The Planning Act*, Council must send a copy of its Conditional Use Order to
  - a) the applicant,
  - b) the Minister (c/o the Brandon Community Planning Office), and
  - c) every person who made representation at the hearing.
- 4. Councils are requested to include in their resolution and/or Conditional Use Order, notification that the applicant may appeal council's decision to reject the application or appeal a condition imposed by council related to its approval as per Section 118.2 of *The Planning Act*.
- As per Section 118.2(2)(b), an applicant may appeal the following decisions of a board or council to the Municipal Board:

for an application for approval of a conditional use made in respect of a large-scale livestock operation.

- (i) a decision to reject the application,
- (ii) a decision to impose conditions.
- 5. As per Section 118, no development or expansion of a livestock operation that is the subject of an application under this Division may take place until
  - (a) the application is approved and the applicant complies, or agrees to comply, with any condition imposed on the approval under this Division; and

- (b) the applicant obtains every approval, including any permit or licence, required under an Act, regulation or by-law in respect of the proposed operation or expansion, and complies with, or agrees to comply with, any condition attached to the approval.
- 6. Council is welcome to contact Manitoba Conservation and Climate, Environmental Approvals Branch or Regional Environmental Compliance and Enforcement staff with respect to the Livestock Manure and Mortalities Management Regulation (M.R. 42/98) including compliance and enforcement issues.

#### **Recommended Actions to Proponent**

- 1. That any additional measures identified through subsequent provincial licencing or permitting in order to minimize any identified risks to health, safety and the environment be undertaken.
- 2. That as per Section 118.2(2)(b), an applicant may appeal the following decisions of a board or council to the Municipal Board:
  - (i) a decision to reject the application,
  - (ii) a decision to impose any condition on the approval.

## F. TECHNICAL REVIEW COMMITTEE MEMBERS

Name	Department	Title Branch	Contact
Don Malinowski Municipal Relations		Senior Planner Community Planning Branch	204-945-8353
Petra Loro	Agriculture and Resource Development	Livestock Environment Specialist  Agri-Resource Branch	204-918-0325
Shannon Beattie	Conservation and Climate	Policy Analyst Legislation, Policy and Coordination Branch	204-792-6269
Jeff DiNella	Infrastructure	Senior Development Review Technologist Highway Planning and Design Branch	204-945-2664

#### Appendix A

#### Agri- Resources

Blanton's Feeders has met the land requirements for 10,000 grower-finisher pigs (1430 AU) as follows:

In areas of lower livestock intensity such as the RM of Grassland, it is currently the Province of Manitoba's policy to require sufficient suitable land for all of the nitrogen and half of the phosphorus generated by the livestock. This policy assumes that more land is available in the region to balance manure phosphorus with crop phosphorus removal, should it be necessary in the future.

Typical, modern feeding practices for pig production were used to estimate nutrient excretion for Blanton's Feeders. Realistic, long-term 10-year crop yields from the Manitoba Agricultural Services Corporation (MASC) for Risk Area 2 were used to estimate crop nitrogen uptake and phosphorus removal rates for the crop rotation specified in the proposal.

Land suitability is determined using soil testing for phosphorus and soil survey to establish the agriculture capability. All of the lands with soil tests were below 60 ppm Olsen P, as required to be considered suitable. Detailed soil survey is available to determine the agriculture capability of the land. The agriculture capability of the land included in the proposal is Class 2-5. The main limitations are lack of moisture (M), wetness (W), salinity (N) and bedrock near the surface (R).

The required land base for Blanton's Feeder is 2469 acres. Blanton's Feeder has satisfied the land requirement by demonstrating that they have access to 2691 suitable acres.

#### Water Branch

Proper nutrient management applications that avoid excess loss of nutrients to surface waters are needed on lands receiving manure in southern Manitoba because long-term trend analysis of total phosphorus and total nitrogen has shown significant increases in these nutrients in the Assiniboine and Red rivers (Jones and Armstrong 2002).

The proponent is planning to apply manure in both spring and fall. Applying manure in spring (closer to time of plant uptake) reduces risk of nutrient loss to waters.

For most crops, manure contains an excess of phosphorus (P) compared to nitrogen (N) and as a result, application at N-based rates causes a buildup of soil P. Practices which reduce N losses from the manure improve the N:P ratio in the manure and help slow P buildup when manure is applied at N-based rates. The proponent is planning to apply liquid manure with partial injection, which will reduce N losses compared to broadcast application methods.

The proponent has acknowledged the setback areas for all water features have been observed and excluded from land base calculations. Setbacks should be clearly communicated to and observed by those involved in manure application to minimize the risk of nutrients entering surface and groundwater. Manitoba has included phosphorus as a nutrient by which fertilizer application through manure, synthetic fertilizer, and municipal waste sludge to agricultural lands may be limited. To remain environmentally sustainable over a long-term planning horizon of 25 years or more, the proponent must be able to balance phosphorus inputs from applied manure and other nutrient sources such as commercial fertilizers with crop removal rates to avoid further build-up in soils. Consequently, sufficient land base must be available such that manure can be applied at no more than 1 times crop P removal rates (P

balance). For long-term planning purposes, the proponent needs to have sufficient land available to ensure that manure can be applied at 1 times crop P removal. The proponent acknowledges that 3,800 acres may be required for the long-term environmental sustainability of the operation. The proponent has identified 2,691 acres for manure application. Application to meet crop N requirements is estimated to use 2,469 acres. Application at 2 times the crop removal of P is estimated to use 1,900 acres (3,800 acres is estimated to achieve P balance (phosphorus removal equal to phosphorus application) with current crop choices and yield potential).

As phosphorus, levels build up in soils, the concentration of phosphorus in runoff to surface waters increases. It is important to rotate manure application across all spread fields and whenever possible focus manure applications on fields with low Olsen-P soil test levels so as to prevent excessive P buildup when applying manure at rates above P balance (P removal by harvested crops).

The soil test reports indicate elevated soil salinity in one 11.5 ac zone on NE 14-6-21 W, (Zone 1, 11.5 ac, EC about 5 dS/m, Olsen-P 47 ppm; the rest of the zones in the field range from 3-15 ppm Olsen-P). Saline areas generally have reduced yields and are therefore prone to nutrient buildup when manure (or fertilizer) is applied at the same rate as more productive parts of the field (soil test Olsen-P for other zones on the field support this). Saline areas that are less productive should be monitored for nutrient buildup and may require different management.

During manure spreading, setback distances to all groundwater features as prescribed under the Livestock Manure and Mortalities Management Regulation should be considered as a minimum distance.

#### Appendix B - Proponent Response

February 26, 2021

Technical Review Co-ordination Unit Municipal Relations, Room 604 - 800 Portage Avenue, Winnipeg, MB, R3G 0N4

Attn: Don Malinowski, TRC Coordinator

Re: File Nos. TRC -12-076 (Blanton Feeders)

HyLife would like to acknowledge the concerns raised by residents regarding our proposed Blanton Feeders pork production operation on SE-13-06-21-WPM in the Municipality of Grassland. We respect their views and thank them for their time to comment in the Technical Review Committee's (TRC) public review process. In acknowledgement of the potential for public concerns related to this and other proposed developments in the municipality of Grassland, HyLife hosted a virtual open house to inform the public of our proposed growth in the area. We felt it important to reach out to the general public prior to making any formal application to the Province to better understand the concerns of local residents.

#### HyLife - Our Company and our Proposed Blanton Feeders Project

Our company's Manitoba roots date back to some 25 years when two farm families, Janzen and Vielfaure joined together to form what is now HyLife. Today, we are a vertically integrated pork producer that is headquartered in La Broquerie, Manitoba. The majority of our farm and associated operations are located in rural Manitoba.

We manage our integrated operations from "Farms to Foods" within 2 divisions. Our HyLife Farms operations oversee the raising of hogs, including genetics and production, manufacturing and supply of feed, transportation, manure nutrient management and support services. Our HyLife Foods operation oversees the manufacturing, marketing and distribution of quality pork products to both domestic and international markets.

#### **Government Regulations, Monitoring & Enforcement**

In Manitoba, a livestock producer must meet stringent development requirements and undergo a rigorous and complex development review and approval process. This process includes a mandatory provincial government technical review, public reviews, a formal public hearing and various provincial and local council approvals.

In particular, the livestock operation proposal must meet the requirements of <u>The Planning Act</u>, <u>The Groundwater Protection Act</u>, <u>The Environment Act</u>, (Livestock Manure and Mortalities Management

Regulation) and <u>The Water Protection Act</u> (Nutrient Management Regulation) as well as other Provincial Acts and regulatory requirements depending on the nature and location of the proposed project.

Strict government requirements based on good science, good land use planning, professional engineering design and construction, and on-going government monitoring and enforcement protects our natural resources, the environment and the public interest.

#### **Rural Area and Agricultural Zoning**

The proposed 80-acre site is located in an area that is designated as "RURAL POLICY AREA" in The Dennis County Planning District Zoning By-Law No. 20 adopted in 2016. This By-law received extensive community review and was approved by local Municipal Council and the Province of Manitoba as the overall land use planning and development guiding document for the Grasslands Community.

#### The "Rural Policy Area" is established in the development plan with the overall objectives:

- 1. To protect the dominant role of agriculture and resource-related activities within the economy of the Planning District.
- 2. To encourage economic development, growth and diversification in rural areas in an orderly, efficient manner that will maintain and protect the dominant role of agriculture and resource-related activities in the rural area.
- 3. To encourage development and growth which is sustainable, and which efficiently uses land and existing road networks.
- 4. To promote development which is compatible with adjacent land uses, both existing and anticipated.
- 5. To maintain the character and quality of life presently enjoyed in rural areas.
- 6. To encourage growth and development in rural areas in a manner which is compatible with the objectives and policies for urban areas.

HyLife has carefully chosen the proposed site as it is located in the "Rural Policy Area" and is characterized by open agricultural land and is in line with the intent set out in the Zoning By-Law. This farmland would receive manure nutrient fertilizer from the proposed operation to sustainably grow crops. Our pork production operation bio-security requirements coupled with the practical requirement for a sustainable land base to spread manure nutrients ensures the appropriate distribution of livestock operations within agricultural areas.

Local zoning and provincial regulations require minimum separation distances for the facility from property boundaries, single residences, designated land uses, wells and watercourses and designated crown lands. The proposal meets every zoning requirement and in many circumstances, exceeds the minimum separation distance requirements of both the barn and manure storage facility. This proposal exceeds the minimum setback distance from residences.

#### **Odour Control**

At HyLife, we utilize a multi pronged approach to assist in minimizing odour and potential impacts on area neighbours. This initial step is carefully selecting appropriate sites in the agricultural area that will meet or exceed all local and Provincial setback distance requirements.

HyLife employs considerable focus on the in-barn environment to maintain cleanliness and hygiene with efficient barn design and current technology to maintain a comfortable barn temperature and airflow. The barn design employed at this facility will be a deep pit design that eliminates the use of an earthen manure storage at the site and utilizes concrete storages beneath the animals for storing manure. These design considerations help to keep the in-barn production of odor to a minimum, creates a positive living

and working environment for our livestock and staff, and as mentioned, eliminates the requirement of having an earthen manure storage facility on-site.

Outside, we will utilize a 3 row multi-species vegetated shelterbelt around the production facility. This will not only improve the aesthetic appearance of the site, it will also create greater lift to better dissipate and diffuse odours.

With respect to manure nutrient application, our plan is to apply manure in the spring pre-seeding and fall post harvest as a twice per year event. Manure nutrient application will be done on an anticipated 3-year rotational basis. Manure nutrients will be applied in accordance with all applicable environmental regulations and utilize industry leading technologies. Application will also employ equipment designed to incorporate manure during the application process increasing liquid absorption and reducing odour.

Our manure management plans are prepared by certified manure management planners and licensed manure applicators. Application equipment is equipped with GPS technology and manure nutrients are applied at agronomic rates in accordance with all regulations. Manure management activities are governed and enforced by Manitoba Conservation and Climate.

Collectively, these in-barn and outside environmental measures and manure management practices will reduce odour from our proposed operation. Neighbours can be assured that HyLife will make best efforts to address all reasonable concerns brought to its attention. We value our reputation as a good corporate citizen in the communities in which we operate.

#### Water Quality - Protection of Surface Water and Groundwater

The proposed development is located within the Souris River/Whitewater Lake sub-watershed of the Assiniboine River Watershed. It is located outside of the provincially designated Red River Special Management Area that requires special flood risk mitigation measures to protect from flooding and ground and surface water pollution.

As in all cases, provincial regulations regulate all activities that have the potential to contaminate both surface and groundwater supply. Besides livestock operations, this includes urban development of cities, municipal (earthen) sewage lagoons and other treatment systems, gas stations, refuse disposal sites, many types of heavy industry, rural residential subdivisions and individual residential septic fields.

Surface and groundwater protection is provided by means of multi-layered regulations and monitoring and enforcement system. This includes location, design and construction of Professionally Engineered manure storage facilities, certification of manure applicators, strict annual soil testing, and regulating the methods and rate of fertilizer application. Provincial regulation strictly prohibits the application of manure near wells, surface watercourses or over potential aquifer recharge areas (gravel deposits, bedrock outcrops, sinkholes, etc.) The proposed development meets or exceeds all required setbacks from surface watercourses.

#### Manure Storage Safety

A deep pit manure storage facility has been proposed to contain manure from this operation. Such storage is a common and accepted method for storing liquid manure throughout the livestock industry.

Deep pit manure storages have been regulated by the Province of Manitoba since 1995. A permit to construct a concrete manure storage requires a detailed geotechnical assessment of soils; a design prepared by a professional engineer; review of the design and all relevant information by Manitoba

Conservation and Climate prior to issuing the permit; site supervision of the construction by the responsible engineer and finally certification of the storage by the engineer when the work is completed. This process is required for all manure storages constructed in Manitoba.

Since the legislation was enacted in 1995 numerous hog, poultry and dairy storages have been constructed in the Province of Manitoba. This program is among the strongest legislation in North America and has an excellent record of providing safe containment of livestock manure.

As previously mentioned, setbacks are required from surface watercourses and the proposed concrete manure storage meets all setback requirements.

The design and construction standards enforced by the Province of Manitoba ensure that manure storages are designed, constructed and maintained to protect surface and groundwater resources. The Province conducts inspections and audits of manure storages during and after construction to ensure the structural integrity is being maintained. Any storages found to have experienced damage or deterioration are required to implement repairs, managed by professional engineers, to ensure the repairs and changes are done utilizing accepted engineering principles and practices.

#### **Land Base Required to Recycle Crop Nutrients**

Nutrients contained in the manure will be utilized as organic fertilizer for crop production. The organic material contained in the manure acts as a soil amendment by improving soil tilth, fertility, and water retention. Over time, increased soil organic matter content also builds a better and more stable soil structure less prone to erosion.

The manure will be applied as a fertilizer at agronomically accepted rates that will meet crop nutrient requirements. An annual manure management plan must be filed with Manitoba Conservation and Climate prior to application of manure to fields. HyLife conducts soil testing to determine crop nutrient requirements and monitor soil nutrient residual values to ensure they are maintained within regulatory limits. The manure application rate is calculated using reasonable target yields, crop nutrient uptake, residual soil nutrient values and manure nutrient levels. Soil and manure nutrient contents are analysed annually.

As the manure management plans are filed with the Province annually, should a build-up of nutrients begin to occur, the Province would be alerted and require changes in the operation's manure management practices.

The land base required to sustainably support this proposed hog operation has been identified in the assessment filed with the Provincial Technical Review Committee (TRC). In fact, the manure agreements that have been signed with area producers exceed the required spread acres.

Area farmers have long realized that the manure nutrients are a valuable resource and provides a long term, sustainable crop fertilizer product. Demand for manure nutrients has increased exponentially over the past number of years as it is considered a valuable and sometimes preferred alternative for crop fertilization.

#### Water Consumption & Sustainable Water Supply

A new well will be developed for the Blanton Feeders operation.

Prior to the development of a water supply that exceeds 5,500 gallons per day, a Water Rights License must be obtained through Manitoba Conservation and Climate. The license process includes the assessment of the proposed use on the aquifer and other uses. Manitoba Conservation and Climate establishes withdrawal rates that ensure existing users water supply will not be impacted by the new development. The local aquifer is expected to sustain all current uses as well as the proposed development without any concern.

All developments requiring a Water Rights License must comply with the annual groundwater withdrawal limit set by Manitoba Conservation and Climate's Water Licensing Branch.

#### Traffic

There will be additional traffic daily to the proposed development with the addition of 2.5 new staff for the proposed Blanton Feeders operation. There will also be an addition of 6-7 feed trucks and 4-6 livestock trucks per week. Truck schedules are sequenced to ensure efficient traffic movement to avoid congestion within and outside of our operations.

Traffic will use PR 23 which is provincial highway maintained and under the jurisdiction of Manitoba Infrastructure as well as municipal road 120W for 2 miles. Impact on municipal road infrastructure will be limited to this municipal road for the majority of the farm traffic.

#### **Quality of Life and Property Values**

We respect that existing rural-non-farm residents have chosen to reside in a designated Agricultural General area where Agriculture and livestock developments are existing or could be expected to develop in the future. As such, farm activity including crop and livestock production, fertilizer application, farm traffic, noise and farm related odours are to be expected in an agricultural area.

We believe that with mutual understanding and respect, we can both co-exist within the area and be good neighbours.

HyLife has and will continue to be a community partner in rural Manitoba and a contributor to growth and prosperity in a sustainable manner. HyLife is confident that this development is representative of these attributes and our commitment to the sustainable, positive growth within the community.

HyLife, once again would like to thank all individuals who provided comments and appreciate the opportunity to provide a response. We respect the views and opinions of all individuals and hope we have sufficiently addressed the questions and concerns that were brought forward.

Regards,

Sheldon Stott, Senior Director of Corporate Sustainability HyLife Ltd.