

February 1, 2019

Manitoba Sustainable Development Environmental Approvals 1007 Century Street Winnipeg, MB, R3H 0W4

## Attention: Asit Dey, P.Eng.

Dear Sir:

## Subject: RM of Ritchot - St. Adlophe Lagoon Truck Dumping Station

As per our discussion on October 1, 2018, Manitoba Sustainable Development requires confirmation on the structural integrity of the existing lagoon dykes for the proposed access road and truck dump station.

The lagoon dyke, where the proposed access road and truck dump station are to be situated, is in relatively good condition with no visible soft spots or rutting, and did not exhibit any noticeable signs of tension cracking or instability. The exterior and interior slopes of this lagoon dykes are approximately 4H:1V, and the interior slope of the primary cell is armoured with rip rap preventing dyke erosion.

The proposed access road and truck turnaround area for the truck dump station will be expanded on the exterior side of the dyke, towards the ditch along Leblanc Road. A new lagoon access road will be constructed, which will include a new 600 mm diameter culvert as well as new access gates. Vegetation and topsoil will be removed prior to the placement of a non-woven geotextile, and the placement and compaction of 300 mm of granular material. Accordingly, it is in our opinion that if the proposed access road and truck dump station is constructed to our design and specifications, it will not affect the structural integrity of the existing lagoon dykes.

Please find the attached drawings showing the location of the proposed access road and truck dump. If you require additional information please do not hesitate to contact us.

Kind regards,

Jan the

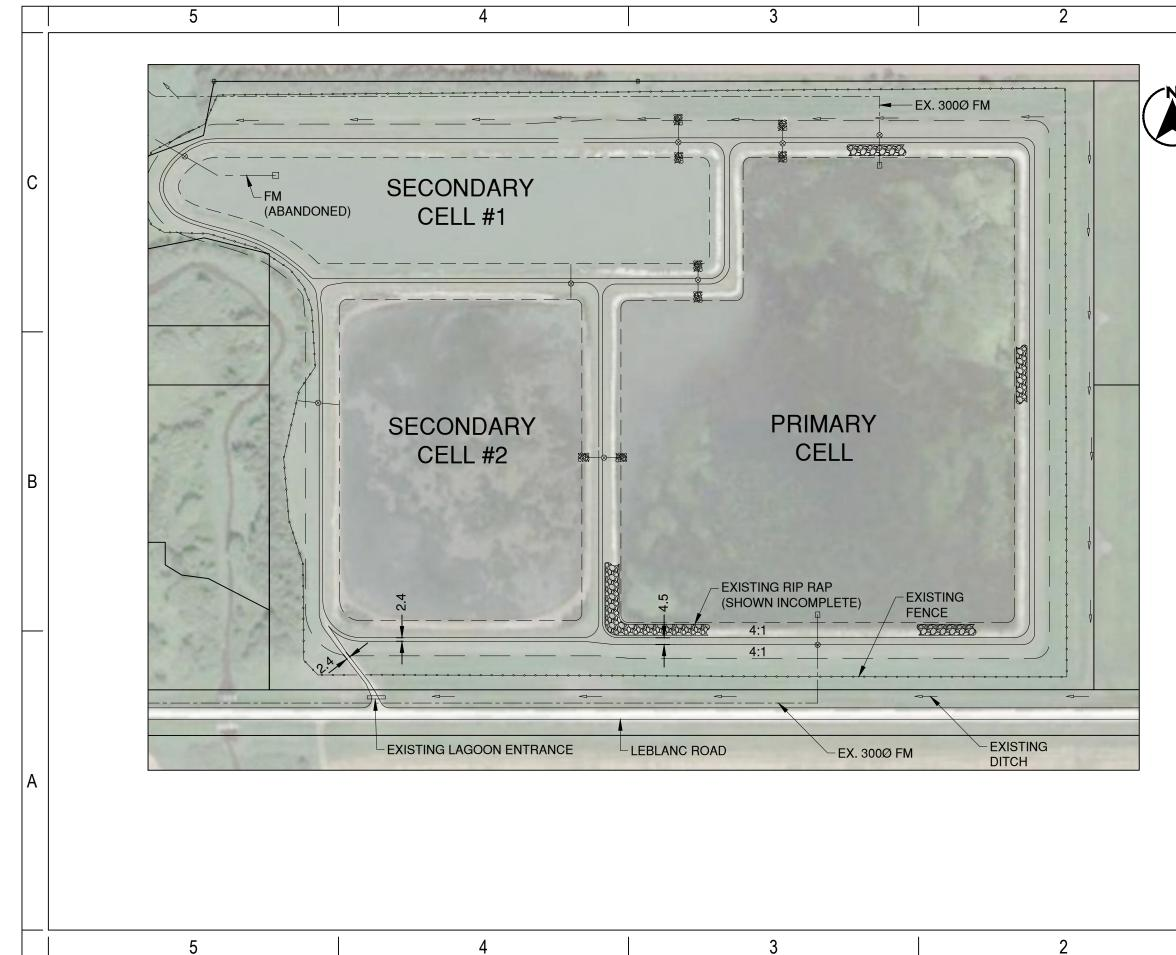
Dana Bredin, P.Eng. Project Engineer

cc: Mike Dumaine, RM of Ritchot WSP ref.: 151-12617-00

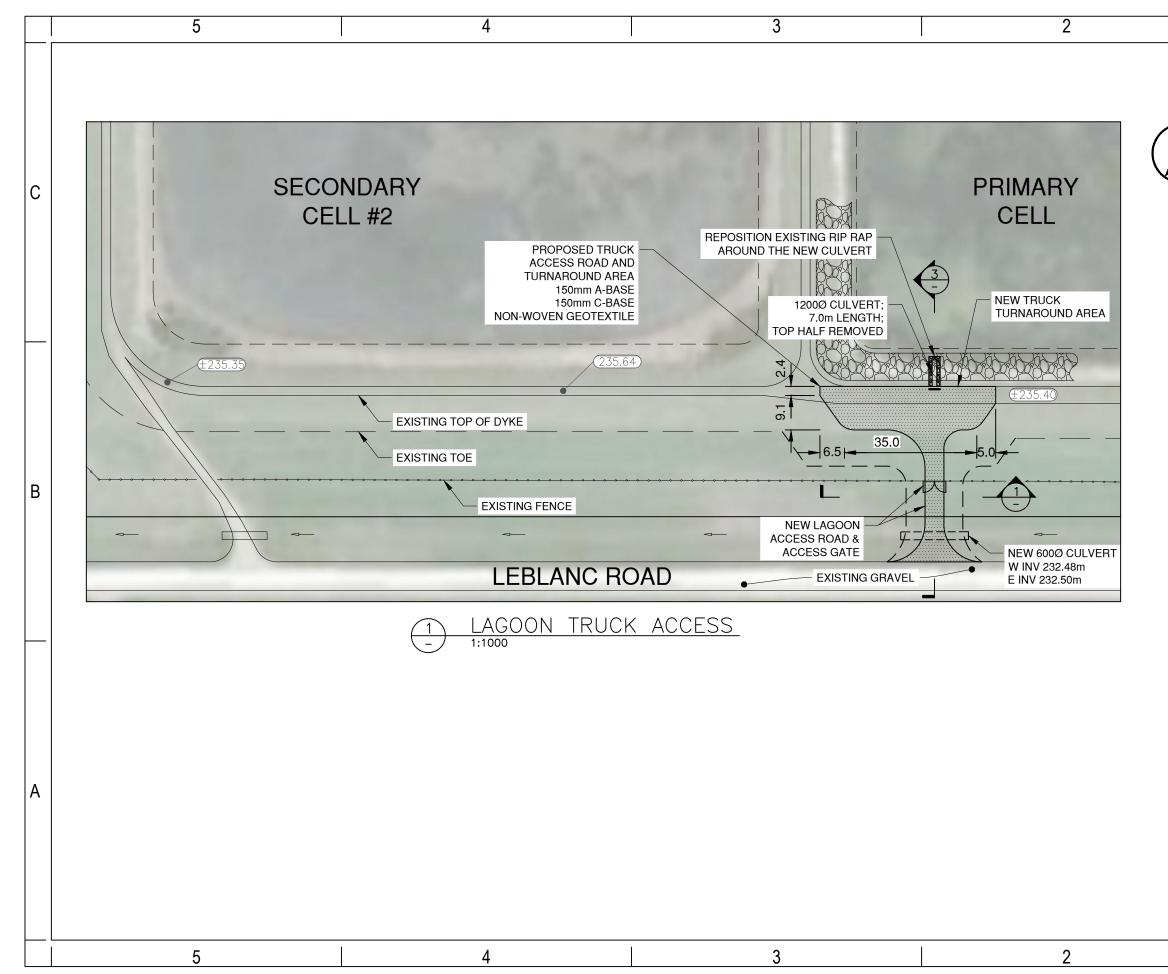
Charles Goss, M.Sc., C.I.T. Water Specialist

1600 Buffalo Place Winnipeg (Manitoba) R3T 6B8 Canada

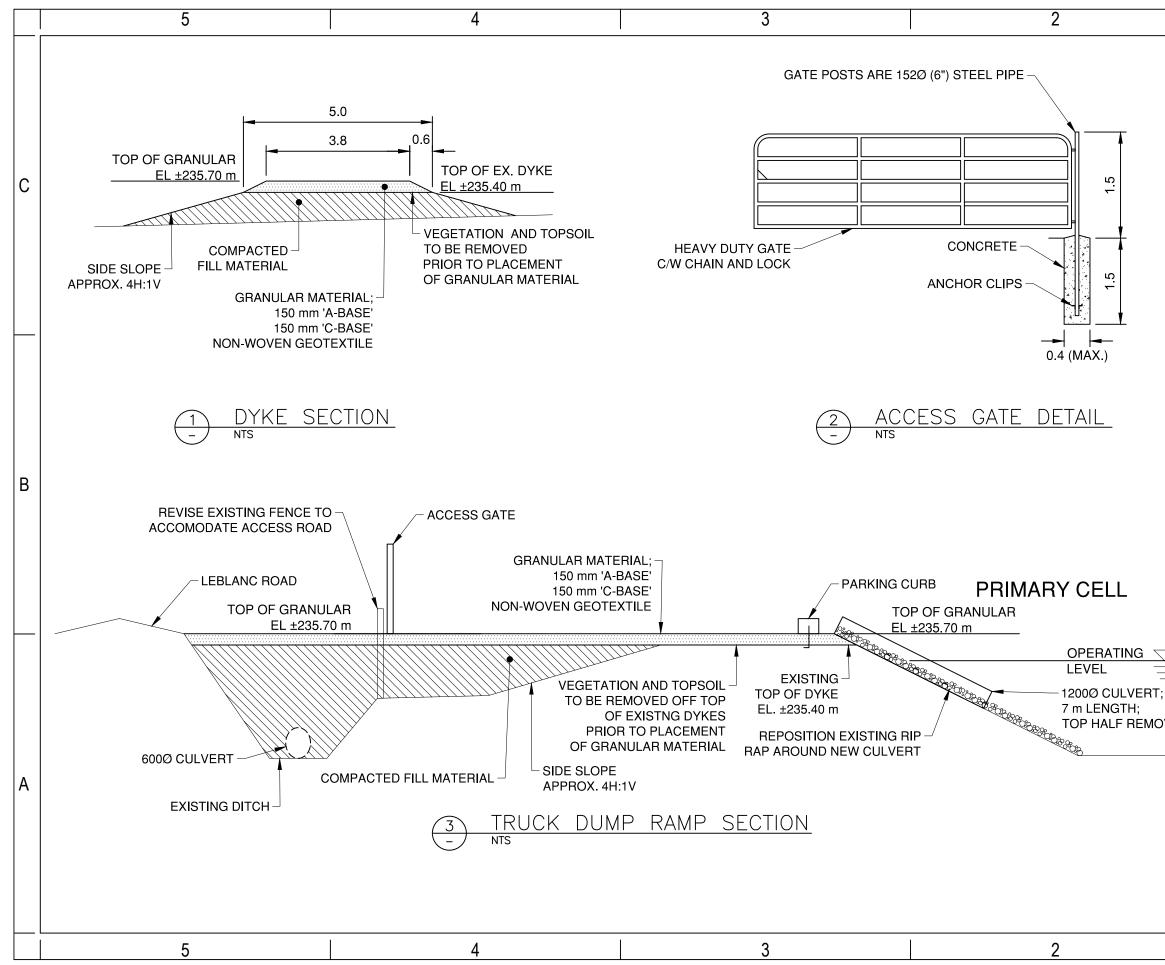
T: +1 204 477-6650 F: +1 204 474-2864 wsp.com



OR - REVISION:			
			_
			-
			-
			1
019/01/23	ISSUED FO	R APPROVAL	] c
DATE		DESCRIPTION	Ŭ
NO:	I	DATE:	1
12617-00 SCALE:	)	2019/01/23	-
0		IF THIS BAR IS NOT 25mm	
	RAWN BY:	PLOTTING SCALE.	
v	Ά		
BY: AI	PPROVED BY:	25mm	
			1
IINF	RASIRU	UIUKE	
	204-474-28	64	-
EF. #:			
IRUC	K DUMI	- KAMP	
			1
	EXISTIN	IG	A
ST. Al		LAGOON	
	PLAN VI		
			4
IMBER:	C101		
IMBER:	C101 1 OF	3	
	1 OF	3	-
	DATE IQ: IQ: IQ: IQ: IQ: IQ: IQ: INF INF INF F. #: ST. AI POSED TRUC	DATE	APPROVED BY: 2617-00 2019/01/23 CALE: D BY: VA BY: VA BY: APPROVED BY:  INFRASTRUCTURE INFRASTRUCTURE INFRASTRUCTURE INFRASTRUCTURE ISOO BUFFALO PLACE WINNIPEG, MANITOBA CANADA R3T 6B8 TEL: 204-477-6650   FAX: 204-474-2864   WWW.WSP.COM  F.# ST. ADOLPHE LAGOON POSED ACCESS ROAD AND TRUCK DUMP RAMP EXISTING



	1			
	ISSUED FOR - REVISION:	$\neg \neg$		
2	1 2019/01/23 ISSUED FOR APPROVAL	_ c		
	IS DATE DESCRIPTION PROJECT NO: DATE:	-		
	151-12617-00         2019/01/23           ORIGINAL SCALE:         IF THIS BAR IS NOT 25mm			
	AS SHOWN LONG, ADJUST YOUR DESIGNED BY: DRAWN BY: PLOTTING SCALE.			
	DTGB VA CHECKED BY: APPROVED BY: 25mm JSB	'		
		$\neg$		
	\\\\])			
	1600 BUFFALO PLACE WINNIPEG, MANITOBA CANADA R3T 6B8 TEL: 204-477-6650   FAX: 204-474-2864   WWW.WSP.COM			
	CLIENT:			
	CLIENT REF. #: PROJECT:			
	ST. ADOLPHE LAGOON			
	PROPOSED ACCESS ROAD AND TRUCK DUMP RAMP	!		
	TITLE:			
	ST. ADOLPHE LAGOON TRUCK DUMP ACCESS OPTIONS			
	SHEET NUMBER:			
	SHEET #: 2 OF 3	— I.		
	ISSUE: ISSUED FOR APPROVAL 1 DATE OF: 2019/01/23			
	ISSUED FOR APPROVAL			



	1				
	ISSUED FOR - REVISION:				
	1 2019/01/23 ISS	SUED FOR APPROVAL	С		
	IS DATE	DESCRIPTION			
	PROJECT NO:	DATE:			
	151-12617-00 ORIGINAL SCALE:	2019/01/23			
	NTS	IF THIS BAR IS NOT 25mm			
	DESIGNED BY: DRAWN	LONG, ADJUST YOUR N BY: PLOTTING SCALE.			
	DTGB VA				
	CHECKED BY: APPRO	VED BY: 25mm			
	JSB				
		ASTRUCTURE			
		ASTRUCTURE			
	L 1	<b>\\\\</b>			
	▶	• • • • <b>•</b> •			
	160	DO BUFFALO PLACE			
	WINNIP	EG, MANITOBA CANADA R3T 6B8	B		
		204–477–6650   FAX: 204–474–2864			
	CLIENT:	WWW.WSP.COM		laov)	
				3Y:(ab	
				-2:50pm BY:(ablaov)	
				3, 201	
_	CLIENT REF. #: PROJECT:			Jan 2	
<u> </u>				pwp	
		PLPHE LAGOON		wina1	
		ACCESS ROAD AND		d Drav	
VED	IRUCK	DUMP RAMP		Isave	
	TITLE:			376/Ur	
			A	h 183	
	ST. ADO	)LPHE LAGOON		publis	
	SECT	TION VIEWS		ID/ACF	
				al\tem	
	SHEET NUMBER:	0107		talloc	
	SHEET #:	C103 ₃ ₀ ₃		apdae	
	ISSUED FOR A	PPROVAL 4		laov/s	
	DATE OF: 2019/01/23	PPROVAL 1		C:\Users\ablaov\appdata\local\temp\AcPublish 18376\Unsaved Drawing1.dwg Jan 23. 2019	
		1		N.	